## Image Set A: High-Contrast Images




Image 1. Mars hemisphere. Scale: Mars is 6,787 km in diameter.

### Image 1 Questions

- What is the feature across the middle?
- What do you think the circles on the left side are?



Is There Water on Mars? An Educator's Guide With Activities for Physical and Earth and Space Science




Image 2. A view across the Argyre Planitia. Scale: The large crater in the upper right is about 200 km in diameter.

### Image 2 Questions

- What is the line on the horizon above the Martian surface?
- How high above the surface is it?
- What causes it to be visible?



Is There Water on Mars? An Educator's Guide With Activities for Physical and Earth and Space Science




Image 3. Martian volcanoes and fault lines. Scale: The lower volcano is 90 by 130 km.

## Image 3 Questions

- Which came first, the volcano or the impact craters? How can you tell?
- What might have caused the channels on the side of the volcanoes?
- What are the lines in this image? What might have caused them?



Is There Water on Mars? An Educator's Guide With Activities for Physical and Earth and Space Science




Image 4. A section of the Candor Chasm. Scale: This section is about 125 km wide and 8 km deep.

## Image 4 Questions

- What do you think caused the valley?
- What do you think shaped the cliffs on the edges of the canyon?How did this canyon get so wide?



Is There Water on Mars? An Educator's Guide With Activities for Physical and Earth and Space Science

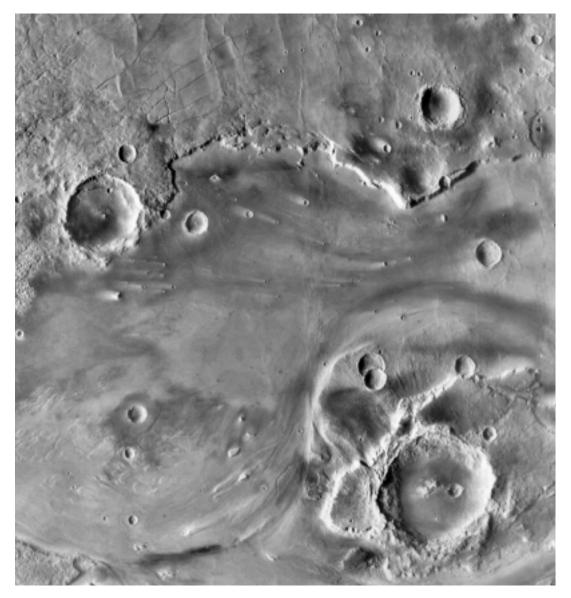


Image 5. Landform at the mouth of the Kasei Vallis. Scale: The crater in the lower right is about 100 km across.

#### Image 5 Questions

- Explain which came first, the fractures or the large crater in the center left?
- Which came first, the crater in the bottom center or the channel?
- Which direction did the fluid flow? Is any fluid apparent now?
- What caused the "tails" behind the small craters in the channel?
- What sequence of events and processes makes most sense in explaining all these features?



Is There Water on Mars? An Educator's Guide With Activities for Physical and Earth and Space Science

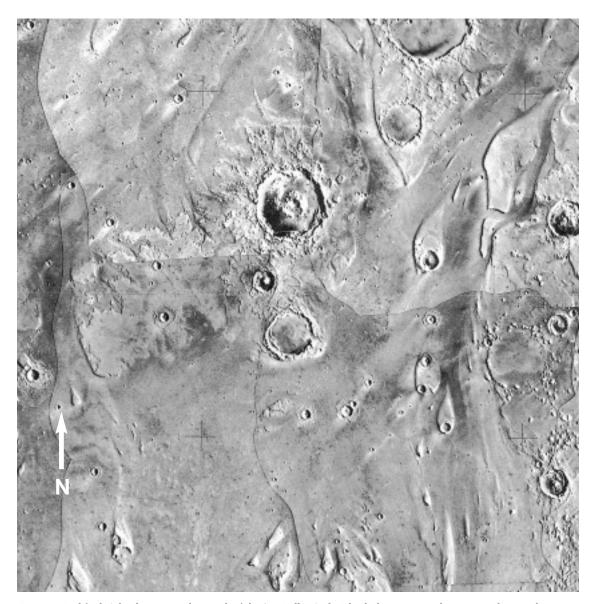


Image 6. Pathfinder's landing site at the mouth of the Ares Vallis. Scale: The dark crater near the center is about 60 km across.

## Image 6 Questions

- What do you notice about this region?
- How might the teardrop-shaped landforms have formed?
- What might make this region a desirable landing site?
- Do you see anything that might make this an interesting area to explore?



Is There Water on Mars? An Educator's Guide With Activities for Physical and Earth and Space Science

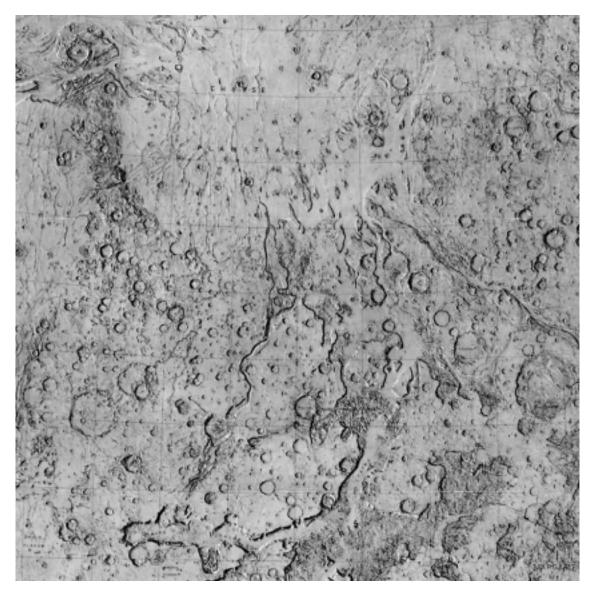


Image 7. Regional view of Ares Vallis and the Chryse Planitia. Scale: The map shows an area roughly 3,000 by 3,400 km.

#### Image 7 Questions

- · How big is this area?
- What is the general topography of this region? Which direction is uphill?
- How much water flowed in this region, a little or a lot?
- From where might the water that flowed in these channels have come?
- Why is the area at the end of the channel so smooth?
- What do you think the Chryse Planitia looked like when water flowed in the channels?
- Describe the distribution of craters in this region.
- What might explain this pattern of distribution?
- What are some differences between the craters on the plain and in the highlands?






Image 8. The view from Pathfinder toward Twin Peaks. Scale: The Twin Peaks are about 1 km away and are about 50 m tall.

#### Image 8 Questions

- Does this look like any place on Earth?
- Why did the landing site look so smooth when it is really full of boulders?
- What are some ways a plain such as this can become littered with rocks?



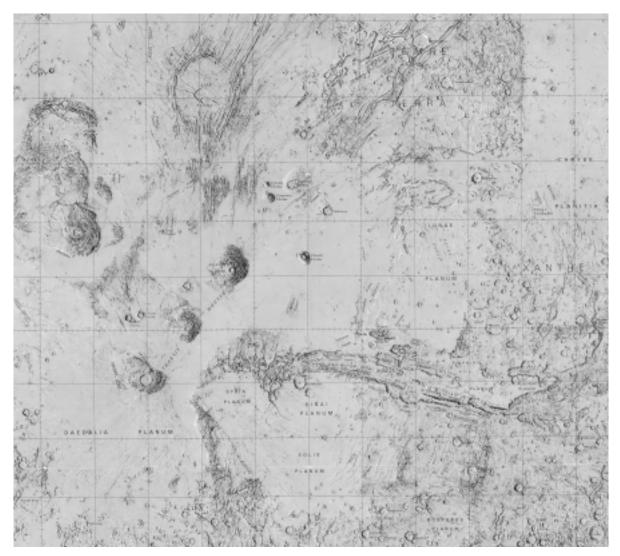


Image 9. Valles Marineris and the surrounding region. Scale: Olympus Mons, the left-hand most volcano, is about 600 km in diameter. The map shows an area roughly 8,250 by 6,750 km.

#### Image 9 Questions

- How many volcanoes can you find?
- How long is the large canyon?
- Does the canyon seem to be a single formation or a series of smaller, distinct canyon systems?
- What might explain having volcanoes, fractures, and canyon systems in one area of Mars?



Is There Water on Mars? An Educator's Guide With Activities for Physical and Earth and Space Science




Image 10. The Ophir Chasma. Scale: The Ophir Chasma is about 125 by 325 km, and the walls are about 5 km tall.

## Image 10 Questions

- What processes have affected this canyon?
- Why might the plateau be so smooth?



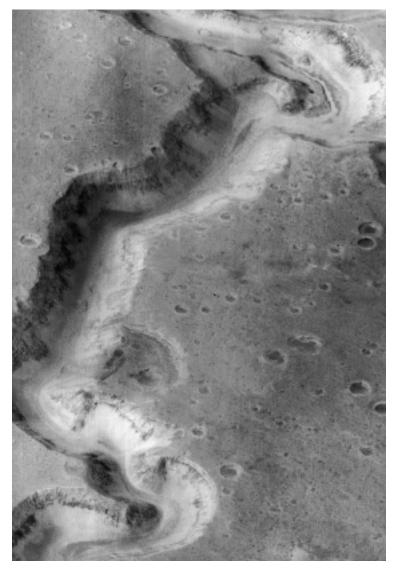


Image 11. The Nanedi Vallis. Scale: The image size is 9.8 by 15 km, and the canyon is about 2.5 km wide.

#### Image 11 Questions

- What processes have affected this canyon?
- What evidence is there for the idea that water flowed here?
- What evidence is there against the idea that water flowed here?



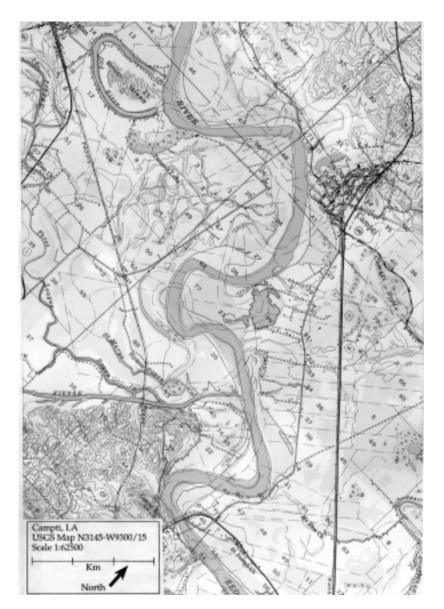


Image 12. Oxbows and meanders on the Red River in Campti, Louisiana. Scale: The area shown is about 10 by 17 km.

#### Image 12 Questions

- How are the two banks different as the river goes around a bend?
- How did the oxbow lakes form?
- How does the Red River compare with the Nanedi canyon?



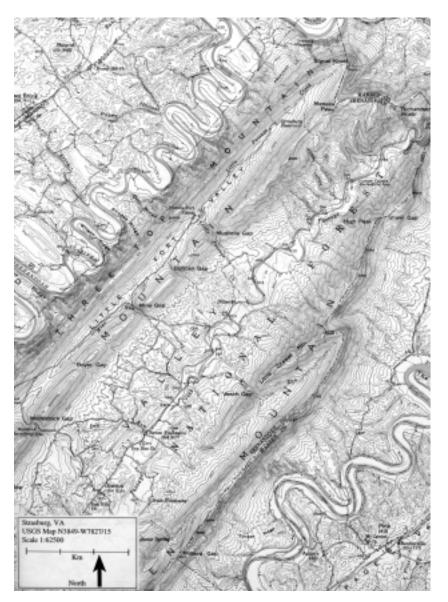


Image 13. Meanders on the Shenandoah River near Strasburg, Virginia. Scale: The area shown is about 13 by 17 km.

#### Image 13 Questions

- $\bullet\,$  How do the valleys carved by the Shenandoah and Red Rivers compare to the Nanedi Vallis?
- How long might it take for a river to form a valley of this size?
- On which side of each sharp turn is the bank steeper?
- What factors might influence how quickly a valley forms?



Is There Water on Mars? An Educator's Guide With Activities for Physical and Earth and Space Science



Image 14. The Martian South Pole. Scale: This view is about 3,375 km across.

## Image 14 Questions

- How might one tell whether the poles are covered with water ice or dry ice?
- What might cause the spiraling shape of the poles?



Is There Water on Mars? An Educator's Guide With Activities for Physical and Earth and Space Science

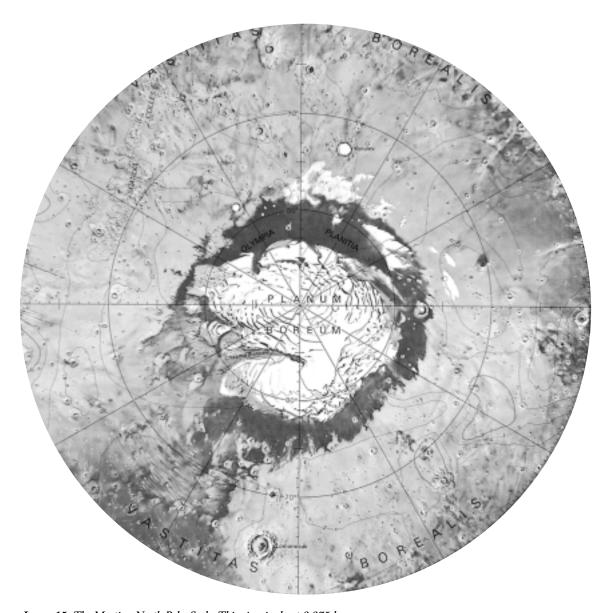


Image 15. The Martian North Pole. Scale: This view is about 3,375 km across.

## Image 15 Questions

- How might one tell whether the poles are covered with water ice or dry ice?
- What might cause the spiraling shape of the poles?

